





3 Bed Terraced House For Sale

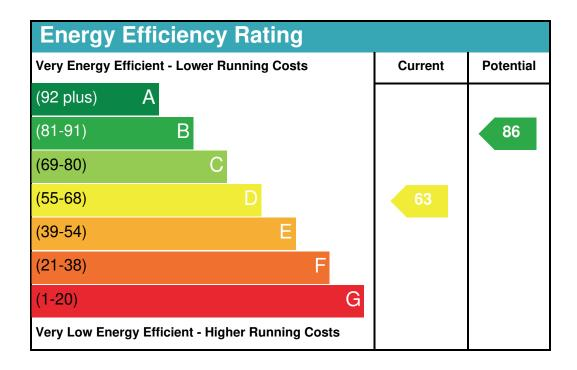
47, Cheneys Road, London, E11 3LL

Property Status : On The Market

Report Generated on 08 / 11 / 2023



Energy Performance Certificate



Current Energy Efficiency

63 / D

Inspection Date

18 / 05 / 2014

Tenure

Owner-occupied

Number Habitable Rooms

6

Potential Energy Efficiency

86 / B

Valid Until

18 / 05 / 2024

Local Authority

E09000031

Total Floor Area

936.46 Sqft



Neighbouring Planning History

Full Address of Property / Update Submission	Planning Reference number	Planning Description
52 Cheneys Road, Leytonstone, London, E11 3LN 25-05-2021	Ref. No. : 210578 Decision - Detailed Plans Approved	Lawful Development Certificate Proposed - Construction of dormer roof extension to main rear roof and extension above two storey rear outrigger, together wit
42 Cheneys Road, Leytonstone, London, E11 3LN 25-05-2021	Ref. No.: 203922 Decision - Detailed Plans Approved	Lawful Development Certificate (Proposed)- Construction of dormer roof extension to main rear roof, and roof extension above two storey outrigger, together
50 Cheneys Road, Leytonstone, London, E11 3LN 13-07-2023	Ref. No. : 231296 Decision - Detailed Plans Approved	Lawful Development Certificate (Proposed) - Construction of dormer roof extension to main rear roof, and roof extension above two storey outrigger, together
27 Chichester Road, Leytonstone, London, E11 3LH 28-06-2021	Ref. No. : 211958 Decision - Detailed Plans Submitted	Construction of a single storey rear and side infill extension at ground floor level (including roof lantern).
32 Wragby Road, Leytonstone, London, E11 3LB 21-09-2023	Ref. No.: 231207 Decision - Detailed Plans Approved	Construction of a single storey glazed corridor between the main dwelling house and rear garden outbuilding. Conversion of the domestic garage into a habitab
17 Wragby Road, Leytonstone, London, E11 3LD 11-01-2022	Ref. No. : 213563 Decision - Detailed Plans Approved	Lawful Development Certificate (Proposed)-Construction of dormer roof extension to main rear roof and extension above two storey rear projection together wit
17 Wragby Road, Leytonstone, London, E11 3LD 11-01-2022	Ref. No. : 213562 Decision - Detailed Plans Approved	Construction of a single storey rear wraparound extension at ground floor level.
23 Kingsdown Road Leytonstone London E11 3LW 27-02-2020	Ref. No. : 200567 Decision - Detailed Plans Submitted	Lawful Development Certificate (Proposed) - Construction of dormer roof extension to main rear roof and extension above two storey outrigger, together with i
32 Kingsdown Road, Leytonstone, London, E11 3LP 25-05-2021	Ref. No. : 210853 Decision - Refused	Lawful Development Certificate (Proposed)-Construction of dormer roof extension to main rear roof and extension above two storey rear projection together wit
56 Wragby Road, Leytonstone, London, E11 3LB 15-06-2023	Ref. No. : 231304 Decision - Detailed Plans Submitted	Construction of a single storey rear wraparound extension at ground floor level.
59 Chichester Road, Leytonstone, London, E11 3LJ 20-05-2021	Ref. No. : 210920 Decision - Detailed Plans Approved	Lawful Development Certificate (Proposed) - Construction of dormer roof extension to main rear roof and extension above two storey outrigger, together with i
80 Cheneys Road, Leytonstone, London, E11 3LN 04-10-2021	Ref. No. : 212594 Decision - Refused	Lawful Development Certificate (Proposed) â€"Construction of single storey rear extension, first floor and rear dormer roof extension above two storey outrig



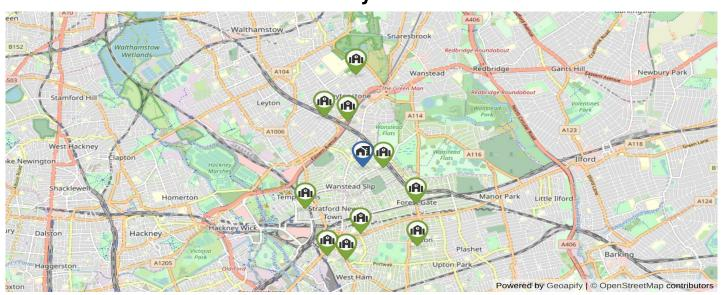
Primary Schools



Schools Map Legend :				F	rimary So	chools	-
OFSTED RATING	NOT SPECIFIED	OUTSTANDING	GOOD		REQUIR	ES IMPROVEME	ENT
School Details		Ofsted Rating	Pupils	Distance	Gender	Has Nursery	Private
The Jenny Hammond Primary Sch Elsham Road, Leytonstone, London, E11 3		0	404	0.16 Miles	Mixed	0	0
Buxton School 234 Cann Hall Road, Leytonstone, London	, E11 3NN	0	1199	0.24 Miles	Mixed	•	0
Mayville Primary School Lincoln Street, London, E11 4PZ			376	0.24 Miles	Mixed	0	0
Downsell Primary School Downsell Road, Leyton, London, E15 2BS			468	0.37 Miles	Mixed	0	0
Maryland Primary School Gurney Road, London, E15 1SL		<u> </u>	438	0.5 Miles	Mixed	0	0
George Tomlinson Primary Schoo Harrington Road, Leytonstone, London, E1		0	464	0.64 Miles	Mixed	0	0
Odessa Infant School Wellington Road, London, E7 9BY		0	232	0.68 Miles	Mixed	0	0
Colegrave Primary School Henniker Road, London, E15 1JY			579	0.68 Miles	Mixed	0	0
St James' CofE Junior School Tower Hamlets Road, Forest Gate, Londor	ı, E7 9DA	0	212	0.69 Miles	Mixed	0	0
Newport School Newport Road, London, E10 6PJ			810	0.69 Miles	Mixed	0	0
-							



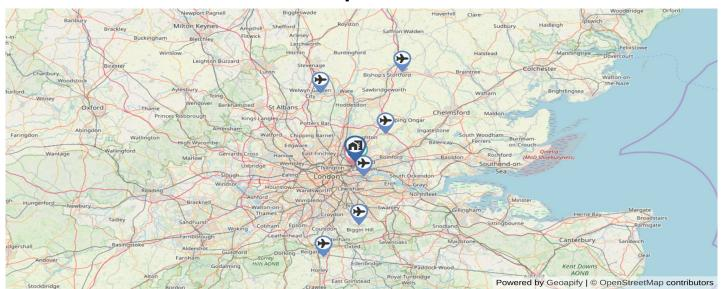
Secondary Schools



Schools Map Legend :				Seco	ndary Sc	hools	
OFSTED RATING	NOT SPECIFIED	OUTSTANDING	GOOD		REQUIR	ES IMPROVEME	ENT
School Details		Ofsted Rating	Pupils	Distance	Gender	Has Nursery	Private
Buxton School 234 Cann Hall Road, Leytonstone, London,	E11 3NN	0	1199	0.24 Miles	Mixed	•	0
Connaught School for Girls Dyers Hall Road, Leytonstone, London, E11	4AE	0	620	0.66 Miles	Girls	0	0
Forest Gate Community School Forest Lane, London, E7 9BB		0	1273	0.8 Miles	Mixed	0	0
Norlington School and 6th Form Norlington Road, Leyton, London, E10 6JZ		\bigcirc	761	0.84 Miles	Boys	0	0
Harris Academy Chobham 40 Cheering Lane, London, E20 1BD			2042	0.89 Miles	Mixed	•	0
Sarah Bonnell School Deanery Road, Stratford, London, E15 4LP		\bigcirc	1330	0.93 Miles	Girls	0	0
Stratford School Academy Upton Lane, Forest Gate, London, E7 9PR		<u> </u>	1512	1.28 Miles	Mixed	0	0
Leytonstone School Colworth Road, Leytonstone, London, E11 1	JD	\bigcirc	960	1.3 Miles	Mixed	0	0
School 21 Pitchford Street, Stratford, E15 4RZ			1236	1.31 Miles	Mixed	•	0
London Academy of Excellence Broadway House, 322 High Street, London,	E15 1AJ		471	1.31 Miles	Mixed	0	0



Transportation



Transportation Map Legend:

Airports

Railway Stations

UG Stations

Bus Stations

Airports

3.95 Miles
9.32 Miles
15.54 Miles
18.47 Miles
24.11 Miles
24.33 Miles
25.72 Miles

Railway Station

Leytonstone High Road, High Road, London E11 4RE, United Kingdom	0.5 Miles
Maryland, London, United Kingdom	0.74 Miles
Wanstead Park, Woodgrange Rd, London E7 0HX, United Kingdom	0.74 Miles
Forest Gate, London E7 0NE, United Kingdom	0.78 Miles

Underground Station

ı	oneoigiouna outation	
	Leyton, Leyton Underground Station Underground Ltd, High Rd. Leyton, London E10 5PS, United Kingdom	0.69 Miles
	Leytonstone, Leytonstone Station Underground Ltd, Church Ln, Bushwood, London E11 1HE, United Kingdom	0.82 Miles
l	Stratford, Stratford Station, Station Street, Stratford, Greater, London E15 1AZ, United Kingdom	1.21 Miles
l	Wanstead, London E11 2RJ, United Kingdom	1.5 Miles

Bus Station

Leytonstone Fire Station (Stop D), United Kingdom	0.28 Miles
Leytonstone Fire Station (Stop E), United Kingdom	0.28 Miles
Leytonstone High Road Station (Stop F), United Kingdom	0.43 Miles
Leytonstone High Road Station (Stop J), United Kingdom	0.49 Miles



Hospitals / GP / Dentists / NHS

Hospitals	
Whipps Cross Hospital	
Leytonstone Whipps Cross Road London E11 1NR	1.58 Miles
Whipps Cross University Hospital	
Whipps Cross Road Leytonstone London E11 1NR	1.58 Miles
East Ham Care Centre	
Shrewsbury Road London E7 8QP	1.78 Miles
Wanstead Hospital	
Makepeace Road London E11 1UU	2.02 Miles
The John Howard Centre	
Forensic Centre for Mental Health 12 Kenworthy Road London E9 5TD	2.14 Miles

GP	
Harrow Road GP Practice	
Triangle House Health Centre 2-8 Harrow Road London E11 3QF	0.17 Miles
Lime Tree Surgery	
321 High Road Leytonstone E11 4JT	0.22 Miles
High Road Surgery	
287 High Road Leytonstone London E11 4HH	0.31 Miles
Kiyani Medical Practice	
Langthorne Health Centre 13 Langthorne Road London E11 4HX	0.36 Miles

Dentists				
0.19 Miles				
0.34 Miles				
0.73 Miles				
0.76 Miles				

Response Times of NHS Services

Category	Approx. Respons Time (Min:Sec)
C1	07 mins 09 secs
C1T	11 mins 55 secs
C2	52 mins 29 secs
C3	07 mins 23 secs
C4	50 mins 28 secs

- **C1:** Calls from people with life-threatening illnesses or injuries such as cardiac arrest or serious allergic reaction (fastest response)
- **C1T:** Calls from people with life-threatening illnesses or injuries such as cardiac arrest or serious allergic reaction where the patient was transported (fastest response)
- **C2:** Emergency calls for conditions and injuries such as burns, epilepsy and strokes (high priority)
- C3: Urgent calls for conditions and injuries such as late stages of labour, non-severe burns, and diabetes. Transportation to A&E may not be required
- **C4:** Less urgent calls for conditions such as diarrhoea and vomiting and urine infections and flu. Advice via phone / GP referral may be recommended over the phone