

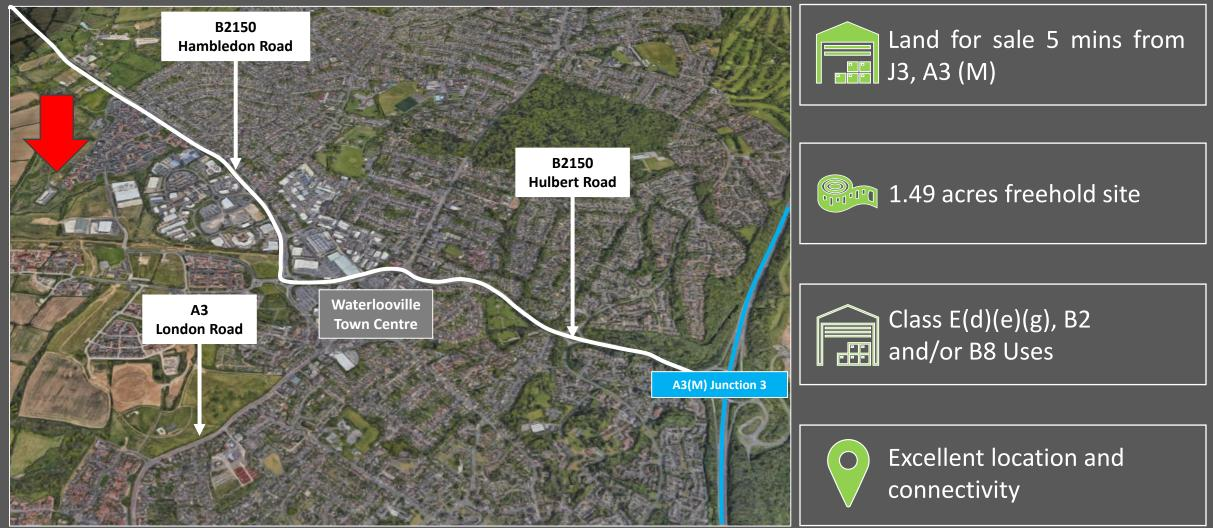
South Plot, Land to the East of Darnel Road HAMBLEDON ROAD, WATERLOOVILLE, PO7 7FZ



FOR SALE

Rare Opportunity to Purchase Freehold Land with Planning Consent for Employment Use Class E, B2 and/or B8 Uses on 1.49 Acres Situated 2 Miles from A3(M) Junction 3

*Aerial plan for identification purposes only



For identification purposes only



Rare opportunity to purchase freehold land with planning consent. Of interest to **owner occupiers, investors and developers.**

Location & Connectivity

The site is located in an established employment area north-west of Waterlooville on the western side of Hambledon Road, close to Brambles Business Park. The Wellington Park residential estate has been developed to the south and east of the site. The new household Waste Recycling Centre is situated to the south. Waterlooville Town Centre is 1.25 miles distance away and J3, A3(M) is a 5 minute drive (approx. 2 miles).

Destinations	Miles
A3(M)	2.0
Waterlooville Town Centre	1.25
M27 J12	7.7
Portsmouth	6.6
Fareham	9.5
Southampton	21.5

ROAD

The site is less than 3 minutes from Waterlooville Town Centre and 5 minutes from the A3(M), Junction 3.

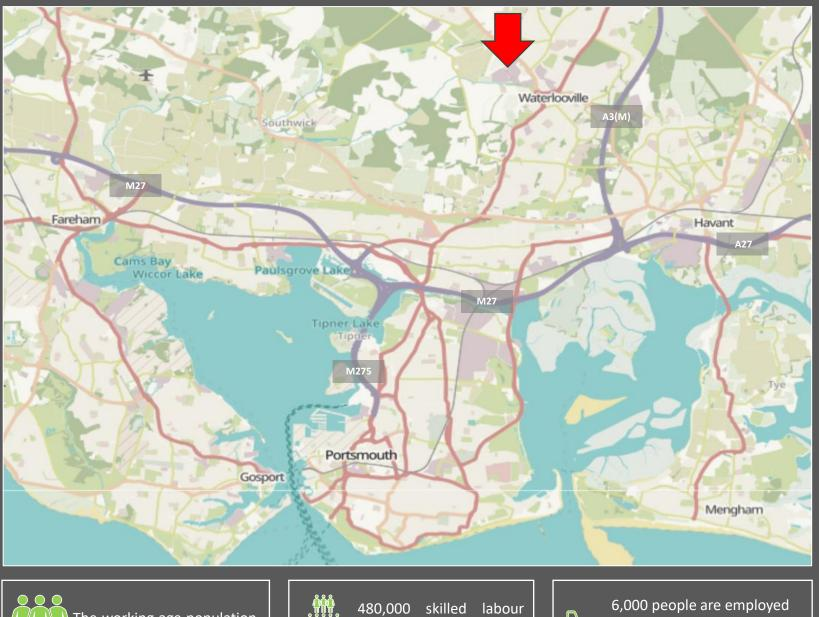


The nearest mainline train station is at Cosham (4.7 miles south) providing frequent and fast rail connections to London.



AIR

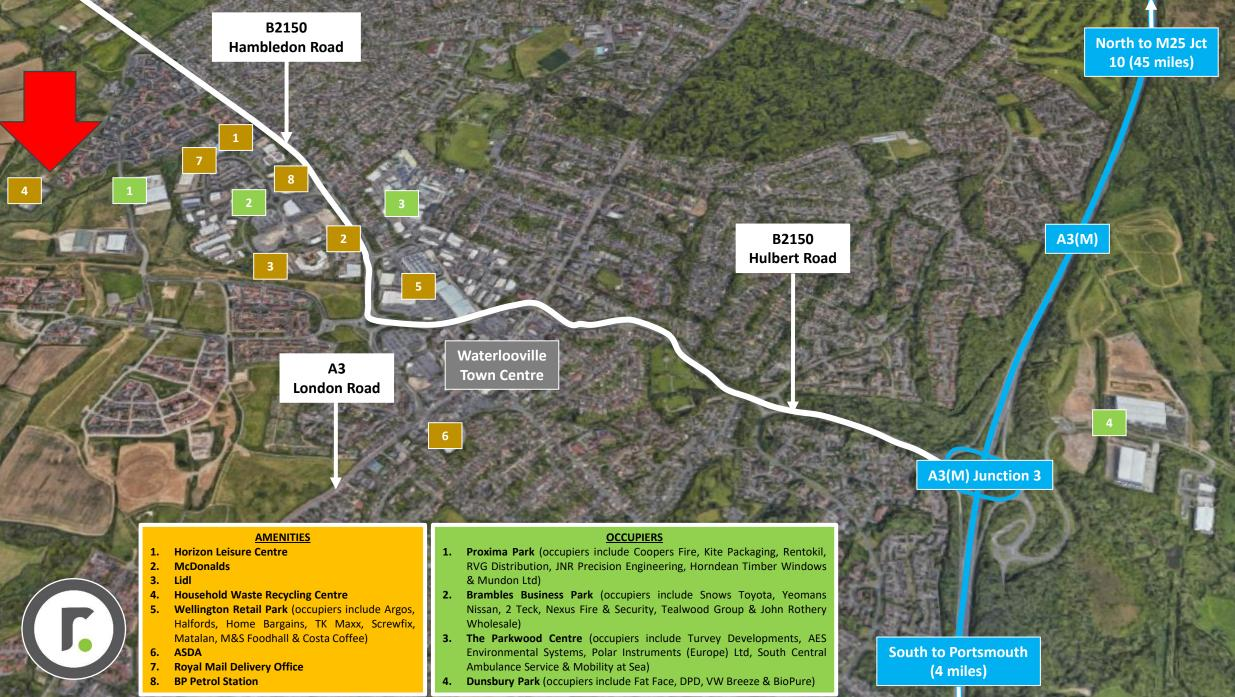
Heathrow Airport is 59 miles away accessed via the A3(M). Southampton Airport is 21.5 miles away, west via the M27.





480,000 skilled labour pool within a 60 minute drive.





*For identification purposes only

Description

The site extends to a total of approximately 1.49 acres and is broadly level, rectangular shape. Access is from Darnel Road via Hambledon Road.



Owned freehold, this site is approximately 1.49 acres in total.

Planning

The site has planning permission granted by Winchester City Council for:

Erection of 3no. buildings (Building S1 comprising up to 2no. units and 710 sqm GIA; Building S2 comprising up to 6no. units and 930 sqm GIA; and Building S3 comprising up to 4no. units and 884 sqm GIA (including mezzanines)) for flexible Class E(d)(e)(g), B2 and/or B8 uses plus associated access, parking, servicing and landscaping.

Planning Application Reference: **21/01005/FUL** Decision Date – 16.02.2023





Planning Permission for Class E(d)(e)(g), B2 and/or B8 Uses

CGI Images

The following CGI images were used in the approved planning application.



South Plot from Darnel Road looking South-West

South Plot from Newlands Walk looking North-East



The site is in an established employment area for the consented uses E(d)(e)(g), B2 and B8.

Tenure

For Sale Freehold.

Planning

The site has planning permission granted by Winchester City Council under 21/01005/FUL.

Technical

A data room is being prepared as part of the site sale. Access will be granted upon completion of registration: <u>Data Room</u> (Please contact Agent for date of availability.)

Sales Process

The site is being offered for sale Freehold via informal tender and Realest will confirm the bid deadline along with bidding requirements to interested parties.

VAT

VAT will apply.

Legal Costs

Each party responsible for their own legal costs.



South Plot, Land off Darnell Road, Waterlooville

SAT NAV: PO7 7FZ

VIEWING AND FURTHER INFORMATION Viewing strictly by prior appointment

Adrian Whitfield	Lauren Udall
Realest	Realest
07901 558730	07799 623239
adrian.whitfield@realest.uk.com	lauren.udall@realest.uk.com

Viewing days are to be arranged in advance and by appointment only.

Crealest 023 8202 3999 realest.uk.com

Andy Hellier Hellier Langston 07930 661782 ah@hlp.co.uk

on



023 8202 3999 • www.realest.uk.com • info@realest.uk.com

Realest give notice that: a. the particulars are set out as a general outline for guidance and do not constitute an offer or contract; b. all descriptions, dimensions and other details are believed to be correct, but any intending purchasers, tenants or third parties should not rely on them as statements or representations of fact; c. All properties are measured in accordance with the RICS property measurement, 1st Edition May 2015 (incorporating IPMS) unless designated NIA/GIA/GEA, in which case properties are measured in accordance with the RICS Code of Measuring Practice (6th Edition); d. Any images may be computer generated. Any photographs show only certain parts of the property as they appeared at the time they were taken – some of the images are archive taken prior to previous occupation.