



SPALDING COMMERCIAL: 01775 765536 www.longstaff.com



Land and Buildings with Full Planning Consent for demolition, and erection of 2 No. Five Bedroom Houses and 1 No. Three Bedroom House Northgate, Pinchbeck, Spalding, Lincs, PE11 3TA

FOR SALE: Guide Price £325,000

'New Build' development for 3 Executive Homes
Pleasant semi-rural setting with open field views
Land area approximately 4,349m<sup>2</sup>
Additional 'paddock' land adjacent available by separate negotiation

SPALDING 01775 766766 GRANTHAM 01476 565371 BOURNE 01778 420406







## **LOCATION**

The land and buildings are located at Wisteria Farm, Northgate, approximately 1 mile from Pinchbeck village centre heading towards West Pinchbeck. Pinchbeck offers a good variety of local shops and amenities including Butchers, 'Spar' shops, Pharmacy, Doctors surgery, Take-aways and Hairdressers, as well as a Primary School, and also lies only 2 miles from Spalding, which then provides further Shopping and leisure facilities, as well as good access to Peterborough, where onward fast train journeys are available to London Kings Cross (within 50 minutes). Spalding Railway Station also connects to Lincoln and Doncaster and beyond to the North.

### **DESCRIPTION**

The site extends to approximately 4,349m<sup>2</sup> and includes the entrance roadway and is shown edged red on the attached Promap plan included in these Particulars (for identification purposes only). Wisteria House, which lies adjacent to part of the site, is in separate ownership.

# **NOTES:**

- The purchaser will be responsible for the costs of removing all existing buildings.
- The purchaser will be required to fence the West and North boundaries with Lincolnshire Post and 3 Rail fencing within 3 months of purchase. All hedging must be set 1.5m inside the fenced boundaries, and Trees planted no doser than 5m inside the fenced boundaries.
- A Right of access to the Pumping Station is reserved over the access roadway at all times.
- The vendor will cease to use the existing access upon completion of a sale.
- There are additional parcels of land to the east and west which could be available for sale by separate negotiation outlined green and blue. A development overage will apply to these areas.

Full Planning Consent was granted by South Holland District Council - Reference No: H14-0810-23 on 6<sup>th</sup> December 2023, for the buildings to be demolished and the land being developed for 3 detached Executive homes. A copy of the formal Planning Consent is available from the Council's website - www.sholland.gov.uk – or is available from the Agent's Spalding Office. Included in these Particulars is a copy of the plans determined by the Planning Application which show the designs of the properties.

NB: There are a number of pre-commencement conditions attached to the planning applications and the purchaser will be responsible for compliance with these and all costs associated with all planning conditions.

### **GENERAL INFORMATION**

**SERVICES** 

Mains electricity and water are presently connected to the site, however, proposed purchasers must check the availability of services they require by making their own enquiries with the relevant Utility providers. Mains drainage is available in Northgate via a Vacuum pumped mains drainage system, the Pumping Station for which is located adjacent to the entrance of the site.

LOCAL AUTHORITIES

Any queries in respect of Planning matters should be addressed direct to South Holland District Council – Planning Department - CALL: 01775 761161

County & Highways: Lincolnshire County Council, County Offices, Newland, Lincoln LN1 1YL

CALL: 01522 552222

Electricity: National Grid - New Supplies - Customer Application Team, Tollend Road,

Tipton, DY4 0HH CALL: 0121 623 9007

Water & Sewerage: Anglian Water Customer Services, PO Box 10642, Harlow, Essex, CM20

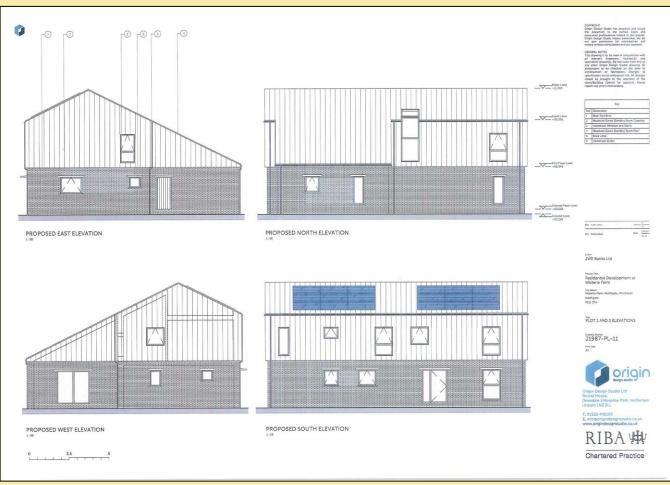
9HA CALL: 08457 919155

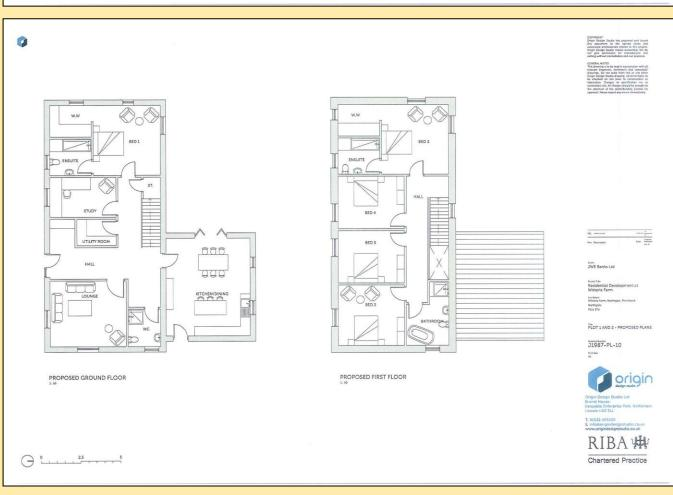




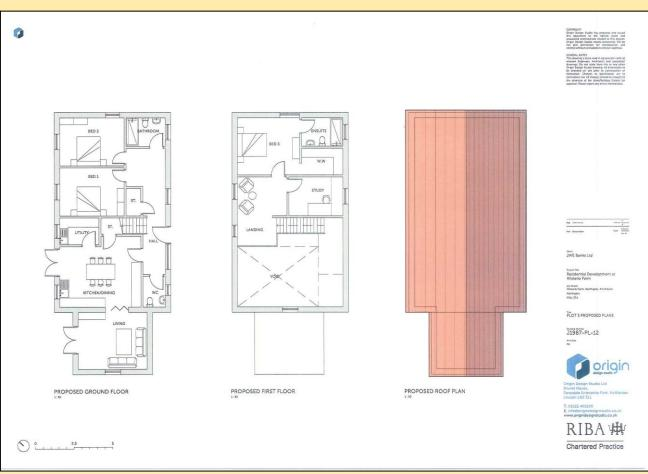
**BUILDINGS TO BE DEMOLISHED** 



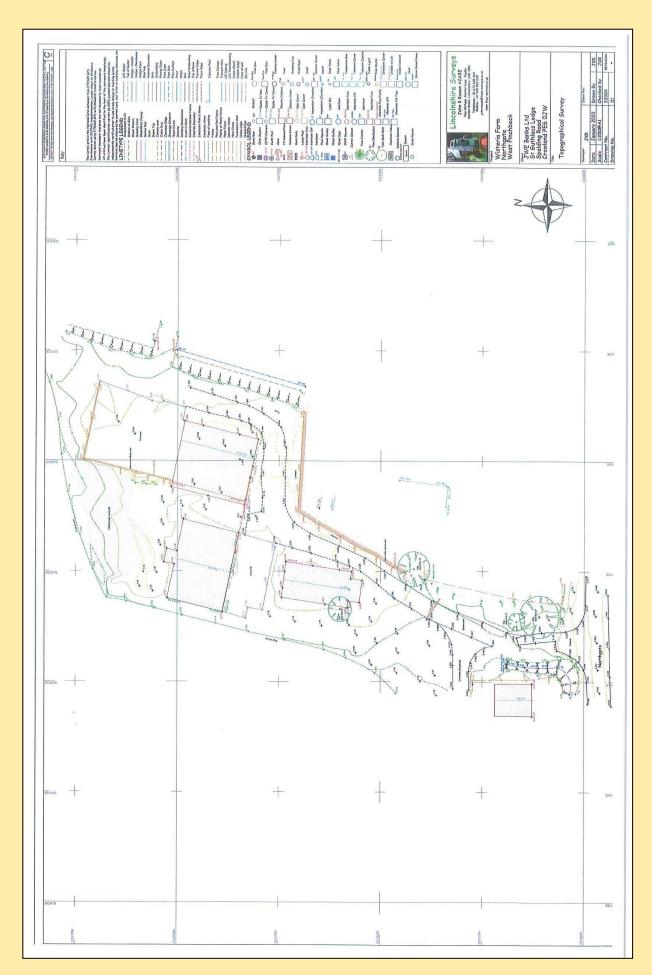








PLOT 3 PROPOSED ELEVATION AND PLAN



### **TENURE** Freehold

### **PARTICULARS CONTENT**

R. Longstaff & Co LLP, their clients and any joint agents accept no responsibility for any statement that may be made in these particulars. They do not form part of any offer or contract and must not be relied upon as statements or representations of fact. They are not authorised to make or give any representations or warranties in relation to the property either here or elsewhere, either on their own behalf or on behalf of their client(s) or otherwise. All areas, measurements or distances are approximate. All text, photographs and plans are for guidance only and are not necessarily comprehensive. It should not be assumed that the property has all necessary planning, building regulation or other consents, and no guarantee is given for any apparatus, services, equipment, or facilities, being connected nor in working order. Purchasers must satisfy themselves of these by inspection or otherwise.

Viewings are by appointment with a copy of particulars to hand. We make every effort to produce accurate and reliable details but if there are any points you would like to discuss prior to making your inspection, please contact our office. We suggest you contact us to check the availability of this property prior to travelling to the area in any case.

Ref: S11396 /Feb 2024

### **ADDRESS**

R. Longstaff & Co. LLP 5 New Road Spalding Lincolnshire PE11 1BS

### **CONTACT**

T: 01775 765536 E: commercial@longstaff.com www.longstaff.com

Plan Reproduced with permission from the
Controller of HM Stationery Office under Licence No
100004279
FOR IDENTIFICATION PURPOSES ONLY

