



See More Online

KFT: Key Facts for Tenants

An Insight Into This Property & the Local Market

Tuesday 09th April 2024



PAULS CROFT, CRICKLADE, SWINDON, SN6

McFarlane Sales & Lettings Ltd

28-30 Wood Street Swindon SN1 4AB 01793 611841 tom@mcfarlaneproperty.com www.mcfarlaneproperty.com





Property **Overview**









Property

Semi-Detached Type:

Bedrooms:

Plot Area: 0.07 acres **Council Tax:** Band B **Annual Estimate:** £1,812 **Title Number:** WT6778

UPRN: 100121027646

Freehold Tenure:

Local Area

Local Authority: Wiltshire **Conservation Area:**

Flood Risk:

• Rivers & Seas

Surface Water

No

Very Low

Low

Estimated Broadband Speeds

(Standard - Superfast - Ultrafast)

19

80

940

mb/s

mb/s

mb/s







Mobile Coverage:

(based on calls indoors)











Satellite/Fibre TV Availability:













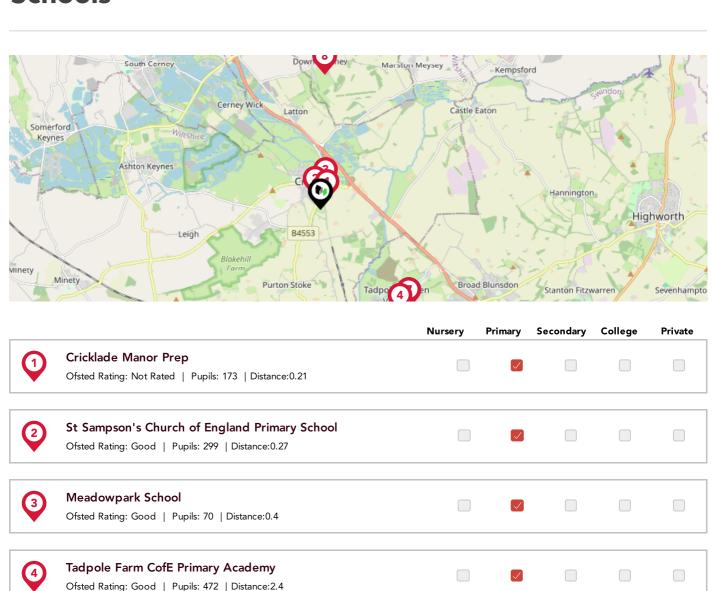


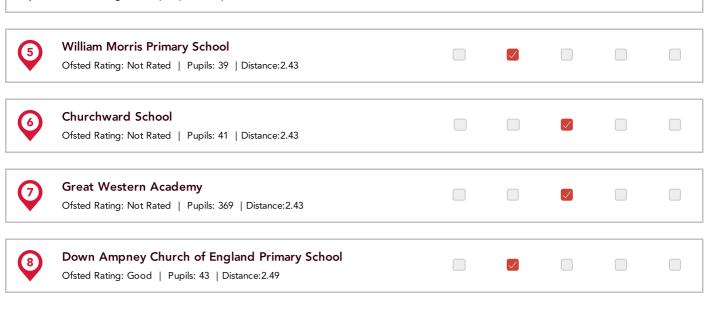




Area **Schools**







Area **Schools**

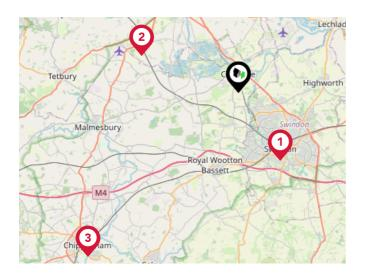




		Nursery	Primary	Secondary	College	Private
9	Oakhurst Community Primary School Ofsted Rating: Good Pupils: 455 Distance:2.72		\checkmark			
10	Red Oaks Primary School Ofsted Rating: Good Pupils: 507 Distance:2.8		\checkmark			
11	Brimble Hill Special School Ofsted Rating: Good Pupils: 100 Distance:2.8		\checkmark			
(12)	Uplands School Ofsted Rating: Outstanding Pupils: 134 Distance:2.8			\checkmark		
13	Abbey Park School Ofsted Rating: Inadequate Pupils: 1003 Distance:2.86			\checkmark		
14	St Francis CofE Primary School Ofsted Rating: Outstanding Pupils: 462 Distance:3.3		▽			
15	Bridlewood Primary School Ofsted Rating: Good Pupils: 241 Distance:3.31		\checkmark			
16	Orchid Vale Primary School Ofsted Rating: Inadequate Pupils:0 Distance:3.32		✓			

Transport (National)





National Rail Stations

Pin	Pin Name	
(Swindon Rail Station	5.86 miles
2	Kemble Rail Station	7.64 miles
3	Chippenham Rail Station	16.47 miles



Trunk Roads/Motorways

Pin	Name	Distance
1	M4 J16	6.41 miles
2	M4 J15	9.51 miles
3	M4 J17	14.21 miles
4	M5 J11A	20.4 miles
5	M5 J11	21.53 miles



Airports/Helipads

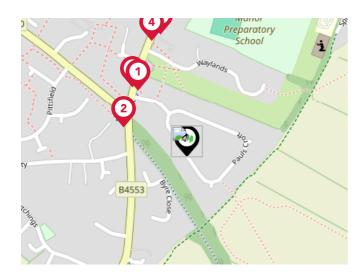
Pin	Name	Distance
1	Gloucestershire Airport	21.86 miles
2	London Oxford Airport	26.92 miles
3	Southampton Airport	52.18 miles
4	Bristol International Airport	40.69 miles



Area

Transport (Local)





Bus Stops/Stations

Pin	Name	Distance
1	Pauls Croft	0.09 miles
2	Turning Circle	0.08 miles
3	Pauls Croft	0.1 miles
4	Town Hall	0.14 miles
5	Town Hall	0.14 miles



McFarlane Sales & Lettings Ltd **Data Quality**

We are committed to comprehensive property data being made available upfront to make the home buying and selling process quicker, easier and cheaper. This is why we have partnered with Sprift, the UK's leading supplier of property-specific data.



Contains public sector information licensed under the Open Government License v3.0

The information contained within this report is for general information purposes only and to act as a guide to the best way to market your property for the asking price.

Sprift Technologies Ltd aggregate this data from a wide variety of sources and while we endeavour to keep the information up to date and correct, we make no representations or warranties of any kind, express or implied, about the completeness, accuracy, reliability, of the information or related graphics contained within this report for any purpose.

Any reliance you place on such information is therefore strictly at your own risk. In no event will we be liable for any loss or damage including without limitation, indirect or consequential loss or damage, or any loss or damage whatsoever arising from loss of data or profits arising out of, or in connection with, the use of this report.



UK Government

For helpful advice, see the full checklist for how to rent in the 'How to Rent' guide at the HM Government website:





McFarlane Sales & Lettings Ltd

28-30 Wood Street Swindon SN1 4AB 01793 611841

> tom@mcfarlaneproperty.com www.mcfarlaneproperty.com





















