




See More Online

KFT: Key Facts for Tenants

An Insight Into This Property & the Local Market Wednesday 17th April 2024



BIRCH STREET, SWINDON, SN1

McFarlane Sales & Lettings Ltd

28-30 Wood Street Swindon SN1 4AB 01793 611841 tom@mcfarlaneproperty.com www.mcfarlaneproperty.com





Property Overview





Property

Туре:	Terraced	Last Sold £/ft ² :	£155
Bedrooms:	2	Tenure:	Freehold
Plot Area:	0.03 acres		
Year Built :	Before 1900		
Council Tax :	Band B		
Annual Estimate:	£1,710		
Title Number:	WT62695		
UPRN:	100121118128		

Local Area

Local Authority:	Swindon	
Conservation Area:	No	
Flood Risk:		
Rivers & Seas	Very Low	
Surface Water	High	

Estimated Broadband Speeds (Standard - Superfast - Ultrafast)

223

mb/s

14 mb/s







Mobile Coverage:

(based on calls indoors)



Satellite/Fibre TV Availability:







Area **Schools**

mcfarlane

ydiard Millicent	and the second s	B4006	Gorse Hill	Greenbridge	Coleview White Hart
Middleleaze Shaw	Westmead 3	kodbourne	1		Covingham Nythe
Lydiord Park Grange Park	Westlea		windon 6 Walc	Walcot East ot West	A4
Freshbrook	Toothill	Kingshill Rose Okus	S Bath S Old Town	Park Sout	Eldene
Spittleborough 16 Spittleborough 16 Spittleborough 16		itowe	4 Croft	Lawn Reens Drive	Liden Commonh Badbury Park

		Nursery	Primary	Secondary	College	Private
	Robert Le Kyng Primary School Ofsted Rating: Good Pupils: 417 Distance:0.07					
2	UTC Swindon Ofsted Rating: Requires Improvement Pupils: 146 Distance:0.32					
3	Even Swindon Primary School Ofsted Rating: Good Pupils: 706 Distance:0.71					
4	The Commonweal School Ofsted Rating: Good Pupils: 1386 Distance:0.8					
5	King William Street Church of England Primary School Ofsted Rating: Good Pupils: 208 Distance:0.85		 Image: A start of the start of			
6	Holy Rood Catholic Primary School Ofsted Rating: Good Pupils: 419 Distance:0.94					
Ø	EOTAS Swindon Ofsted Rating: Good Pupils: 88 Distance:0.96					
8	The Deanery CE Academy Ofsted Rating: Not Rated Pupils: 130 Distance:0.98					



Area **Schools**

mcfarlane

Lydiard Millicent	B4006	Hill Greenbridge Coleview White Hart
Middleleaze Shaw	Westmead Rodbourne	Covingham Nythe
Lydiord Park Grange Park	14 Vestlea Kingviil	Walco: East Walcot West Park North
Freshbrook	UNUS 10	own Park South
Spittleborough	Wichelstowe 11 Croft	16 Lawn Rena Drive Liden Con Badbury Park

		Nursery	Primary	Secondary	College	Private
9	Ferndale Primary School & Nursery Ofsted Rating: Good Pupils: 508 Distance:1.02					
10	Lethbridge Primary School Ofsted Rating: Good Pupils: 484 Distance:1.03					
	East Wichel Primary School & Nursery Ofsted Rating: Good Pupils: 411 Distance:1.09					
12	Hazelwood Academy Ofsted Rating: Good Pupils: 254 Distance:1.12					
13	St Mary's Catholic Primary School Ofsted Rating: Good Pupils: 397 Distance:1.13					
14	Westlea Primary School Ofsted Rating: Good Pupils: 302 Distance:1.16					
15	Drove Primary School Ofsted Rating: Outstanding Pupils: 743 Distance:1.16					
16	The Croft Primary School Ofsted Rating: Outstanding Pupils: 414 Distance:1.31					



Area Transport (National)





National Rail Stations

Pin	Name	Distance
	Swindon Rail Station	0.76 miles
2	Pewsey Rail Station	14.96 miles
3	Kemble Rail Station	12.69 miles





Trunk Roads/Motorways

Pin	Name	Distance
1	M4 J16	2.53 miles
2	M4 J15	3.78 miles
3	M4 J17	14.22 miles
4	M4 J14	15.37 miles
5	M5 J11A	26.28 miles

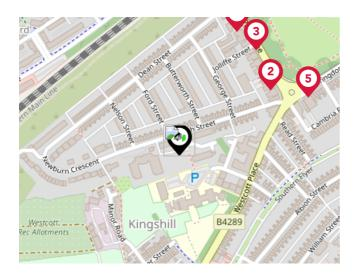
Airports/Helipads

Pin	Name	Distance
	Gloucestershire Airport	27.83 miles
2	London Oxford Airport	28.21 miles
3	Southampton Airport	46.1 miles
4	Bristol International Airport	41.07 miles



Area Transport (Local)





Bus Stops/Stations

Pin	Name	Distance
1	Dean Street	0.16 miles
2	Birch Street	0.13 miles
3	Dean Street	0.15 miles
4	Dean Street	0.2 miles
5	Birch Street	0.16 miles



McFarlane Sales & Lettings Ltd **Data Quality**

We are committed to comprehensive property data being made available upfront to make the home buying and selling process quicker, easier and cheaper. This is why we have partnered with Sprift, the UK's leading supplier of propertyspecific data.



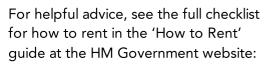
Contains public sector information licensed under the Open Government License v3.0

The information contained within this report is for general information purposes only and to act as a guide to the best way to market your property for the asking price.

Sprift Technologies Ltd aggregate this data from a wide variety of sources and while we endeavour to keep the information up to date and correct, we make no representations or warranties of any kind, express or implied, about the completeness, accuracy, reliability, of the information or related graphics contained within this report for any purpose.

Any reliance you place on such information is therefore strictly at your own risk. In no event will we be liable for any loss or damage including without limitation, indirect or consequential loss or damage, or any loss or damage whatsoever arising from loss of data or profits arising out of, or in connection with, the use of this report.

😻 UK Government





mefarlane

McFarlane Sales & Lettings Ltd

28-30 Wood Street Swindon SN1 4AB 01793 611841 tom@mcfarlaneproperty.com www.mcfarlaneproperty.com











Historic England







Valuation Office Agency



