



See More Online

KFT: Key Facts for Tenants

An Insight Into This Property & the Local Market Wednesday 17th April 2024



BRUNSWICK STREET, SWINDON, SN1

McFarlane Sales & Lettings Ltd

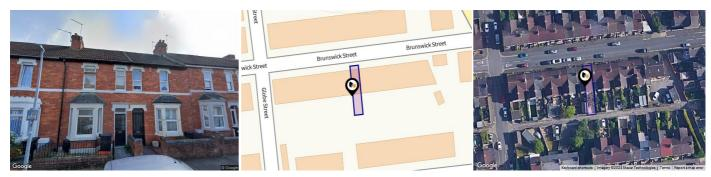
28-30 Wood Street Swindon SN1 4AB 01793 611841 tom@mcfarlaneproperty.com www.mcfarlaneproperty.com





Property Overview





Property

Туре:	Terraced	Tenure:	Freehold	
Bedrooms:	3			
Floor Area:	882 ft ² / 82 m ²			
Plot Area:	0.03 acres			
Year Built :	1900-1929			
Council Tax :	Band C			
Annual Estimate:	£1,954			
Title Number:	WT237383			
UPRN:	100121120704			

Local Area

Mobile Coverage:

(based on calls indoors)

Local Authority:	Swindon	Estimated Br
Conservation Area:	No	(Standard - S
Flood Risk:		
• Rivers & Seas	Very Low	9
• Surface Water	Medium	mb/s

Broadband Speeds Superfast - Ultrafast)











Satellite/Fibre TV Availability:



BT





Property EPC - Certificate



	Brunswick Street, SN1	En	ergy rating
	Valid until 10.08.2027		
Score	Energy rating	Current	Potential
92+	Α		
81-91	B		85 B
69-80	С		
55-68	D	56 D	
39-54	E		
21-38	F		
1-20	G		



Property EPC - Additional Data



Additional EPC Data

Property Type:	House
Build Form:	Mid-Terrace
Transaction Type:	Marketed sale
Energy Tariff:	Single
Main Fuel:	Mains gas (not community)
Main Gas:	Yes
Flat Top Storey:	No
Top Storey:	0
Glazing Type:	Secondary glazing
Previous Extension:	0
Open Fireplace:	1
Ventilation:	Natural
Walls:	Solid brick, as built, no insulation (assumed)
Walls Energy:	Very Poor
Roof:	Pitched, 75 mm loft insulation
Roof Energy:	Average
Main Heating:	Boiler and radiators, mains gas
Main Heating Controls:	Programmer, room thermostat and TRVs
Hot Water System:	From main system
Hot Water Energy Efficiency:	Good
Lighting:	Low energy lighting in 42% of fixed outlets
Floors:	Suspended, no insulation (assumed)
Total Floor Area:	82 m ²



Area **Schools**



Ground	Swindon New Town	
restlea	Grad I Road	Walcot West
Contraction Contraction Contraction		Park N
sbury Way		
othill	A4289 Bath Rand	
Okus	Old Town	Park Park Sout
	3	16-165
West Leaze	0	Lawn Gueens Drive

		Nursery	Primary	Secondary	College	Private
•	King William Street Church of England Primary School Ofsted Rating: Good Pupils: 208 Distance:0.15					
2	Lethbridge Primary School Ofsted Rating: Good Pupils: 484 Distance:0.37					
3	The Commonweal School Ofsted Rating: Good Pupils: 1386 Distance:0.42					
4	Holy Rood Catholic Primary School Ofsted Rating: Good Pupils: 419 Distance:0.43					
5	Robert Le Kyng Primary School Ofsted Rating: Good Pupils: 417 Distance:0.66					
6	The Croft Primary School Ofsted Rating: Outstanding Pupils: 414 Distance:0.66					
Ø	Drove Primary School Ofsted Rating: Outstanding Pupils: 743 Distance:0.68					
8	UTC Swindon Ofsted Rating: Requires Improvement Pupils: 146 Distance:0.71					



Area **Schools**

mcfarlane

	meād Airstrip
Middleleaze Shaw	-
Westmead Rodbourne 12 15 Nythe	7
Swindon Walco: East	、食べ
Westlea	
Grange Park	
Toothill	A K
Old Tailed State of the Line o	
Okus Old Town Park South	
Great Western Wat	Wa
titebonuab Wichelstowe	. 35
10 Croft Badbury Park Badbury Park	

		Nursery	Primary	Secondary	College	Private
9	Lainesmead Primary School and Nursery Ofsted Rating: Good Pupils: 454 Distance:0.76					
10	East Wichel Primary School & Nursery Ofsted Rating: Good Pupils: 411 Distance:0.86					
	Lawn Manor Academy Ofsted Rating: Requires Improvement Pupils: 805 Distance:0.87					
12	Holy Cross Catholic Primary School Ofsted Rating: Requires Improvement Pupils: 324 Distance:0.87					
13	Lawn Primary Ofsted Rating: Good Pupils: 487 Distance:1.08					
•	New College Swindon Ofsted Rating: Good Pupils:0 Distance:1.09					
15	St Joseph's Catholic College Ofsted Rating: Good Pupils: 1306 Distance:1.1					
16	EOTAS Swindon Ofsted Rating: Good Pupils: 88 Distance:1.24					



Area Transport (National)





National Rail Stations

Pin	Name	Distance
	Swindon Rail Station	0.8 miles
2	Bedwyn Rail Station	14.44 miles
3	Kemble Rail Station	13.36 miles





Trunk Roads/Motorways

Pin	Name	Distance
	M4 J15	3.11 miles
2	M4 J16	3.09 miles
3	M4 J14	14.67 miles
4	M4 J17	14.8 miles
5	M4 J13	21.52 miles

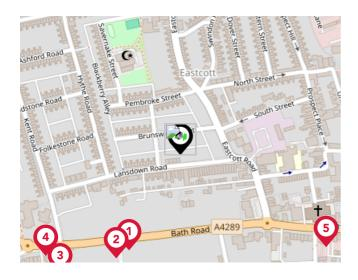
Airports/Helipads

Pin	Name	Distance
1	Gloucestershire Airport	28.41 miles
2	London Oxford Airport	27.91 miles
3	Southampton Airport	45.6 miles
4	Bristol International Airport	41.62 miles



Area Transport (Local)





Bus Stops/Stations

Pin	Name	Distance
1	Fairhaven	0.12 miles
2	Fairhaven	0.14 miles
3	Kent Road Corner	0.2 miles
4	Kent Road	0.19 miles
5	Avenue Road	0.2 miles



McFarlane Sales & Lettings Ltd **Data Quality**

We are committed to comprehensive property data being made available upfront to make the home buying and selling process quicker, easier and cheaper. This is why we have partnered with Sprift, the UK's leading supplier of propertyspecific data.



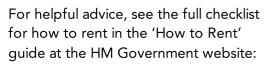
Contains public sector information licensed under the Open Government License v3.0

The information contained within this report is for general information purposes only and to act as a guide to the best way to market your property for the asking price.

Sprift Technologies Ltd aggregate this data from a wide variety of sources and while we endeavour to keep the information up to date and correct, we make no representations or warranties of any kind, express or implied, about the completeness, accuracy, reliability, of the information or related graphics contained within this report for any purpose.

Any reliance you place on such information is therefore strictly at your own risk. In no event will we be liable for any loss or damage including without limitation, indirect or consequential loss or damage, or any loss or damage whatsoever arising from loss of data or profits arising out of, or in connection with, the use of this report.

😻 UK Government





mefarlane

McFarlane Sales & Lettings Ltd

28-30 Wood Street Swindon SN1 4AB 01793 611841 tom@mcfarlaneproperty.com www.mcfarlaneproperty.com











Historic England







Valuation Office Agency



