Peina

HIGH LOWSCALES | SOUTH LAKES | CUMBRIA





A spacious two-bedroom apartment in a striking barn conversion with breathtaking views

Millom 2.0 miles | Ulverston 16.8 miles | Barrow-in-Furness 23.0 miles | Windermere 30.1 miles M6 Junction 36 36.5 miles



Accommodation in Brief

Sitting Room/Dining Room | Kitchen
Two Bedrooms each with En-suite Facilities

Parking | Private Decked Area

The Property


The apartment occupies the first floor of a wonderful barn conversion in a magnificent setting. Although the property occupies the first floor of the barn, the hillside layout of the building provides step-free access from ground level to the apartment. Nestled in the glorious Cumbrian countryside of the southwestern Lakes, the location is a huge draw for interested parties looking for a rural escape.

The substantial barn has been converted with great attention to detail to create three apartments that are perfect for modern requirements. The apartment is laid out for open plan living and has been finished with simple, elegant décor that adds to the relaxing atmosphere. There is a spacious sitting room/dining room affording excellent views of the Duddon Estuary and the Irish Sea. The kitchen is fitted with an induction hob, combination microwave oven and cooker hood. There are two bedrooms, each with en-suite facilities. The apartment also benefits from an external decked patio area in a raised position that makes the most of the fabulous views.






















Externally

The apartment has access to parking and a private decked outdoor area, ideal for all fresco dining and sitting and relaxing, absorbing the breathtaking views all around.

Local Information

The property is well-positioned for exploring this beautiful area. The driveway to the properties continues as a footpath into the Whicham Valley towards the 600-metre high Black Combe. The adjacent Millom Park is perfect for woodland walks and the secluded beaches at Haverigg and Silecroft are within a few minutes' drive, as is the Hodbarrow RSPB reserve and the historic market town of Broughton-in-Furness, with its Georgian market square.

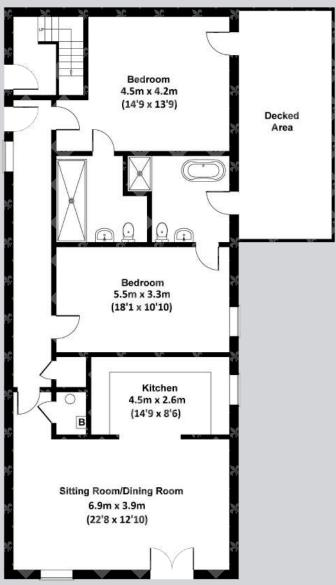
Nearby, there are pretty drives to the Duddon Valley that inspired Wordsworth to write 34 sonnets, Corney Fell and Coniston Water. To the north, the coast road takes you to the coastal section of the Lake District National Park, Muncaster Castle, "La'al Ratty" steam railway, the former Roman port of Ravenglass, and picturesque Eskdale and Wasdale (home to Scafell Pike). Heading east, you'll find the market town of Ulverston, the Lakeside and Haverthwaite Railway, the Medieval village of Cartmel and, from Lakeside, boat cruises on Windermere.

For schooling there is both primary and secondary schooling available in Millom, along with a nursery. There are train links from Millom just a short drive from High Lowscales, with local trains to Lancaster, and onward to all national centres.





Floor Plans



First Floor Flat (Ground Floor Access)

Directions

Travelling from the M6, exit at Junction 36 and take the A590 signposted for Barrow. Keep following signs for A590 Barrow for 23 miles. On reaching the roundabout at Greenodd, take the first exit onto the A5092 which becomes the A595 at Grizebeck. Follow the A595 and signposts for Millom for 6.5 miles, then take the left-hand turn onto the A5093 just after St Anne's Church, Thwaites. Continue for around 2 miles through the villages of The Green and The Hill, and head downhill past Ghyll Scaur Quarry on the right-hand side. 0.25 miles after the quarry, before the road bends left towards Millom, turn right after a farm (Low House farm) on your right. Follow this minor road uphill and just after the brow of the hill, turn right onto the single-track farm road (by a Public Footpath sign pointing uphill). Drive over the first cattle grid and continue slowly up the road and over a second cattle grid. When the road bends to the left, take the right fork (signposted to High Lowscales). Continue uphill through a gate (please shut the gate) and drive slowly when approaching the blind hump. Continue past farm outbuildings on the left, over a third cattle grid and up to the property.

Note: Please ensure that you close any gates on the farmland.

Google Maps

what3words



///linen.mainframe.such

Wayleaves, Easements & Rights of Way

The property is being sold subject to all existing wayleaves, easements and rights of way, whether or not specified within the sales particulars.

Services

Mains electricity, electric central heating, water from borehole. Private drainage.

Postcode Council Tax EPC Tenure

LA18 5JL Band C Rating C Freehold

Viewings Strictly by Appointment

T: 01434 622234 E: corbridge@finestgroup.co.uk





Finest Properties

15 Market Place | Corbridge | Northumberland | NE45 5AW

01434 622234 corbridge@finestgroup.co.uk finestproperties.co.uk

Specialists in the marketing of distinctive property

IMPORTANT INFORMATION Finest Properties, for themselves and for the Vendors and Lessors of this property whose Agents they are give notice that: (1) The particulars are set out as a general outline only for the guidance of intended purchasers or lessees and do not constitute, nor constitute part of, an offer or contract; (2) All descriptions, dimensions, reference to condition and necessary permissions for use and occupation and other details are given without responsibility and any intending purchasers or tenants should not rely on them as statements or representations of fact, but must satisfy themselves by inspection or otherwise as to the correctness of each of them; (3) No person in the employment of Finest Properties, has any authority to make or give any representation or warranty whatever in relation to this property.