




See More Online

KFT: Key Facts for Tenants

An Insight Into This Property & the Local Market Wednesday 01st May 2024



134, STAFFORD STREET, OLD TOWN, SWINDON, SN1

McFarlane Sales & Lettings Ltd

28-30 Wood Street Swindon SN1 4AB 01793 611841 tom@mcfarlaneproperty.com www.mcfarlaneproperty.com





Property **Overview**





Property

Туре:	Flat / Maisonette
Bedrooms:	1
Floor Area:	387 ft ² / 36 m ²
Year Built :	1900-1929
Council Tax :	Band A
Annual Estimate:	£1,465
UPRN:	10094331015

Local Area

Local Authority:	Swindon	
Conservation Area:	No	
Flood Risk:		
Rivers & Seas	Very Low	
Surface Water	High	

Estimated Broadband Speeds (Standard - Superfast - Ultrafast)





Mobile Coverage:

(based on calls indoors)



Satellite/Fibre TV Availability:





Property EPC - Certificate



	SWindon, SN1	Ene	ergy rating
	Valid until 30.09.2031		
Score	Energy rating	Current	Potential
92+	Α		
81-91	B		
69-80	С	69 c	76 C
55-68	D	09 C	
39-54	E		
21-38	F		
1-20	G		



Area **Schools**

mcfarlane

Recreation Ground	Swindon New Town	0	WalcotEast
2a Bernard Andrewson (7)		Walc 8 est 03	Park North
Nay 0			
Hangshill Road	A4289 Bath Ruid Old Town	Lawns op	
	3	Park	awn

		Nursery	Primary	Secondary	College	Private
•	King William Street Church of England Primary School Ofsted Rating: Good Pupils: 208 Distance:0.27					
2	Holy Rood Catholic Primary School Ofsted Rating: Good Pupils: 419 Distance:0.34					
3	Lethbridge Primary School Ofsted Rating: Good Pupils: 484 Distance:0.53					
4	UTC Swindon Ofsted Rating: Requires Improvement Pupils: 146 Distance:0.58					
5	The Commonweal School Ofsted Rating: Good Pupils: 1386 Distance:0.58					
6	Drove Primary School Ofsted Rating: Outstanding Pupils: 743 Distance:0.59					
Ø	Robert Le Kyng Primary School Ofsted Rating: Good Pupils: 417 Distance:0.62					
8	Lainesmead Primary School and Nursery Ofsted Rating: Good Pupils: 454 Distance:0.73					



Area **Schools**

mcfarlane

Hillmead		B4006	Gorse Hill	Greenbridge	Coleview White Hart	Lotmead Farm Airstrip
Middleleaze Shaw	The second				Covingham	S
	Westmead	ourne		2	Nythe	
		Swind	don 9	Walco: East	SATE EUPRE	
	Westlea		Walcot W	Vest		119
Grange Park		NIIgshill < 1		15 Park Nor	뇌소전기 티 비	Ask. Vi
	Toothill	Kingshill Road		一部件	Dorcan	
Freshbrook		Okus	Old Town	Park South	Eldene	
Great Western	war	The state		Lawn Preen	Liden	Wa
Great Wess	Wichelstov	IP I I I I I I I I I I I I I I I I I I	Croft	Lawn veens Drive	Common	
16 ay Lange		East the	Croft	J.J.S.E	Badbury Park	

		Nursery	Primary	Secondary	College	Private
9	Holy Cross Catholic Primary School Ofsted Rating: Requires Improvement Pupils: 324 Distance:0.78					
10	The Croft Primary School Ofsted Rating: Outstanding Pupils: 414 Distance:0.81					
	Lawn Manor Academy Ofsted Rating: Requires Improvement Pupils: 805 Distance:0.89					
12	St Joseph's Catholic College Ofsted Rating: Good Pupils: 1306 Distance:1					
13	East Wichel Primary School & Nursery Ofsted Rating: Good Pupils: 411 Distance:1.01					
14	EOTAS Swindon Ofsted Rating: Good Pupils: 88 Distance:1.07					
15	New College Swindon Ofsted Rating: Good Pupils:0 Distance:1.08					
16	Ferndale Primary School & Nursery Ofsted Rating: Good Pupils: 508 Distance:1.14					



Area Transport (National)





National Rail Stations

Pin	Name	Distance
	Swindon Rail Station	0.62 miles
2	Bedwyn Rail Station	14.6 miles
3	Kemble Rail Station	13.23 miles





Trunk Roads/Motorways

Pin	Name	Distance
1	M4 J15	3.23 miles
2	M4 J16	3.12 miles
3	M4 J14	14.77 miles
4	M4 J17	14.82 miles
5	M4 J13	21.59 miles

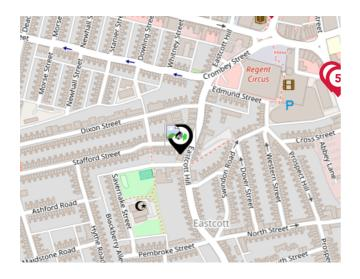
Airports/Helipads

Pin	Name	Distance
	Gloucestershire Airport	28.26 miles
2	London Oxford Airport	27.81 miles
3	Southampton Airport	45.77 miles
4	Bristol International Airport	41.66 miles



Area Transport (Local)





Bus Stops/Stations

Pin	Name	Distance
1	Commercial Road	0.17 miles
2	Regent Circus	0.19 miles
3	Regent Circus	0.19 miles
4	Durham Street	0.19 miles
5	Durham Street	0.19 miles



McFarlane Sales & Lettings Ltd **Data Quality**

We are committed to comprehensive property data being made available upfront to make the home buying and selling process quicker, easier and cheaper. This is why we have partnered with Sprift, the UK's leading supplier of propertyspecific data.



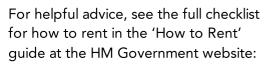
Contains public sector information licensed under the Open Government License v3.0

The information contained within this report is for general information purposes only and to act as a guide to the best way to market your property for the asking price.

Sprift Technologies Ltd aggregate this data from a wide variety of sources and while we endeavour to keep the information up to date and correct, we make no representations or warranties of any kind, express or implied, about the completeness, accuracy, reliability, of the information or related graphics contained within this report for any purpose.

Any reliance you place on such information is therefore strictly at your own risk. In no event will we be liable for any loss or damage including without limitation, indirect or consequential loss or damage, or any loss or damage whatsoever arising from loss of data or profits arising out of, or in connection with, the use of this report.

😻 UK Government





mefarlane

McFarlane Sales & Lettings Ltd

28-30 Wood Street Swindon SN1 4AB 01793 611841 tom@mcfarlaneproperty.com www.mcfarlaneproperty.com











Historic England







Valuation Office Agency



