




See More Online

## **KFT:** Key Facts for Tenants

An Insight Into This Property & the Local Market **Monday 17<sup>th</sup> June 2024** 



ST MARYS GROVE, GORSE HILL, SWINDON, SN2

#### McFarlane Sales & Lettings Ltd

28-30 Wood Street Swindon SN1 4AB 01793 611841 tom@mcfarlaneproperty.com www.mcfarlaneproperty.com





### Property **Overview**





#### **Property**

**Property Shell** Type:

**Bedrooms:** 

Floor Area:  $322 \text{ ft}^2 / 30 \text{ m}^2$ 1900-1929 Year Built: **Council Tax:** Band A **Annual Estimate:** £1,465

#### **Local Area**

**Local Authority: Conservation Area:** No

Flood Risk:

• Rivers & Seas

• Surface Water

Swindon

No Risk

Very Low

**Estimated Broadband Speeds** 

(Standard - Superfast - Ultrafast)

**12** 

80

1000 mb/s

mb/s

mb/s



**Mobile Coverage:** 

(based on calls indoors)













Satellite/Fibre TV Availability:
























66 | D

55-68

39-54

21-38

1-20

## Property

### **EPC - Additional Data**



#### **Additional EPC Data**

Flat **Property Type:** 

**Build Form: End-Terrace** 

**Transaction Type:** Rental

**Energy Tariff:** Off-peak 7 hour

Main Fuel: Mains gas (not community)

Main Gas: Yes

Floor Level: 00

Flat Top Storey: No

**Top Storey:** 0

**Glazing Type:** Double glazing, unknown install date

**Previous Extension:** 

0 **Open Fireplace:** 

**Ventilation:** Natural

Walls: Solid brick, as built, no insulation (assumed)

Walls Energy: Poor

**Roof:** (another dwelling above)

Main Heating: Boiler and radiators, mains gas

**Main Heating** 

Programmer and room thermostat **Controls:** 

**Hot Water System:** From main system

**Hot Water Energy** 

**Efficiency:** 

Good

Lighting: Low energy lighting in all fixed outlets

Floors: Suspended, no insulation (assumed)

**Total Floor Area:**  $30 \, \text{m}^2$ 

# Area **Schools**

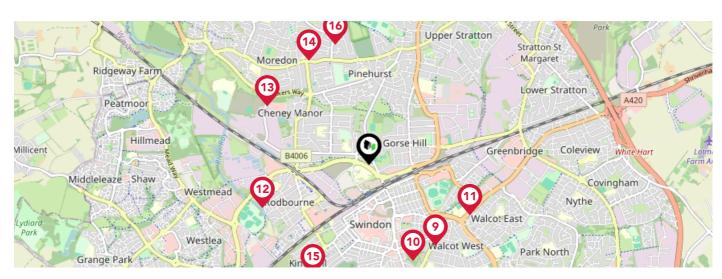




|   |   | Nursery | Primary      | Secondary               | College | Private |
|---|---|---------|--------------|-------------------------|---------|---------|
| 1 | EOTAS Swindon Ofsted Rating: Good   Pupils: 88   Distance:0.28  |         |              | $\overline{\mathbf{v}}$ |         |         |
| 2 | Ferndale Primary School & Nursery Ofsted Rating: Good   Pupils: 508   Distance:0.28                   |         | <b>▽</b>     |                         |         |         |
| 3 | St Mary's Catholic Primary School Ofsted Rating: Good   Pupils: 397   Distance:0.43                   |         | $\checkmark$ |                         |         |         |
| 4 | Gorse Hill Primary School Ofsted Rating: Requires Improvement   Pupils: 483   Distance:0.44           |         | <b>✓</b>     |                         |         |         |
| 5 | Swindon Academy Ofsted Rating: Good   Pupils: 1858   Distance: 0.64                                   |         | <b>▽</b>     | ✓                       |         |         |
| 6 | UTC Swindon Ofsted Rating: Requires Improvement   Pupils: 146   Distance:0.77                         |         |              | $\checkmark$            |         |         |
| 7 | Crowdys Hill School Ofsted Rating: Good   Pupils: 230   Distance: 0.85                                |         |              | $\checkmark$            |         |         |
| 8 | Holy Cross Catholic Primary School Ofsted Rating: Requires Improvement   Pupils: 324   Distance: 0.95 |         | <b>✓</b>     |                         |         |         |

# Area **Schools**

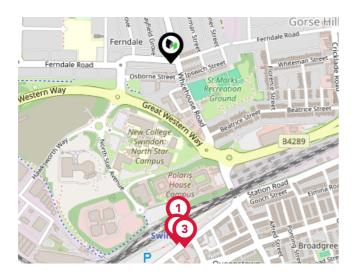




|             |  | Nursery | Primary      | Secondary    | College | Private |
|-------------|--|---------|--------------|--------------|---------|---------|
| 9           | Drove Primary School Ofsted Rating: Outstanding   Pupils: 743   Distance: 0.96           |         |              |              |         |         |
| 10          | Holy Rood Catholic Primary School Ofsted Rating: Good   Pupils: 419   Distance:0.97      |         | $\checkmark$ |              |         |         |
| <b>11</b>   | St Joseph's Catholic College Ofsted Rating: Good   Pupils: 1306   Distance: 1.04         |         |              | V            |         |         |
| 12          | Even Swindon Primary School Ofsted Rating: Good   Pupils: 706   Distance: 1.06           |         | $\checkmark$ |              |         |         |
| 13          | Nova Hreod Academy Ofsted Rating: Good   Pupils: 832   Distance:1.08                     |         |              | $\checkmark$ |         |         |
| 14)         | Rodbourne Cheney Primary School Ofsted Rating: Outstanding   Pupils: 284   Distance:1.11 |         | igwidth      |              |         |         |
| <b>(15)</b> | Robert Le Kyng Primary School Ofsted Rating: Good   Pupils: 417   Distance: 1.14         |         | $\checkmark$ |              |         |         |
| 16          | Greenmeadow Primary School Ofsted Rating: Good   Pupils: 246   Distance:1.15             |         | $\checkmark$ |              |         |         |

## **Transport (National)**





#### National Rail Stations

| Pin | Name                 | Distance   |  |
|-----|----------------------|------------|--|
| 1   | Swindon Rail Station | 0.38 miles |  |
| 2   | Swindon Rail Station | 0.42 miles |  |
| 3   | Swindon Rail Station | 0.43 miles |  |



#### Trunk Roads/Motorways

| Pin | Name    | Distance    |  |
|-----|---------|-------------|--|
| 1   | M4 J16  | 3.43 miles  |  |
| 2   | M4 J15  | 4.03 miles  |  |
| 3   | M4 J14  | 15.38 miles |  |
| 4   | M4 J17  | 14.95 miles |  |
| 5   | M5 J11A | 25.86 miles |  |



#### Airports/Helipads

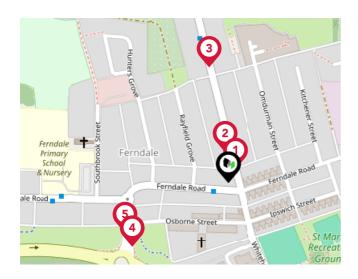
| Pin | Pin Name                |             |
|-----|-------------------------|-------------|
| •   | Gloucestershire Airport |             |
| 2   | Gloucestershire Airport | 27.89 miles |
| 3   | London Oxford Airport   | 27.18 miles |
| 4   | London Oxford Airport   | 27.21 miles |



### Area

## **Transport (Local)**





#### Bus Stops/Stations

| Pin             | Name                  | Distance   |  |
|-----------------|-----------------------|------------|--|
| 1               | Bradleys Corner       |            |  |
| Bradleys Corner |                       | 0.03 miles |  |
| 3               | St Mary's Grove       | 0.13 miles |  |
| 4               | North Star Roundabout | 0.13 miles |  |
| 5               | North Star Roundabout | 0.13 miles |  |



# McFarlane Sales & Lettings Ltd **Data Quality**

We are committed to comprehensive property data being made available upfront to make the home buying and selling process quicker, easier and cheaper. This is why we have partnered with Sprift, the UK's leading supplier of property-specific data.



## Contains public sector information licensed under the Open Government License v3.0

The information contained within this report is for general information purposes only and to act as a guide to the best way to market your property for the asking price.

Sprift Technologies Ltd aggregate this data from a wide variety of sources and while we endeavour to keep the information up to date and correct, we make no representations or warranties of any kind, express or implied, about the completeness, accuracy, reliability, of the information or related graphics contained within this report for any purpose.

Any reliance you place on such information is therefore strictly at your own risk. In no event will we be liable for any loss or damage including without limitation, indirect or consequential loss or damage, or any loss or damage whatsoever arising from loss of data or profits arising out of, or in connection with, the use of this report.



#### **UK Government**

For helpful advice, see the full checklist for how to rent in the 'How to Rent' guide at the HM Government website:





#### McFarlane Sales & Lettings Ltd

28-30 Wood Street Swindon SN1 4AB 01793 611841

> tom@mcfarlaneproperty.com www.mcfarlaneproperty.com





















