




See More Online

# MIR: Material Info

The Material Information Affecting this Property

### Monday 09<sup>th</sup> December 2024



### **BLUEBERRY AVENUE, MANCHESTER, M40**

15B Cheetham St Rochdale OL16 1DG 01706 648277 rochdale@martinco.com rochdale.martinco.com

Martin & Co





### Property **Overview**





#### Property

Туре:	Terraced
Bedrooms:	2
Plot Area:	0.05 acres
Year Built :	2007
Council Tax :	Band B
<b>Annual Estimate:</b>	£1,609
Title Number:	MAN87504

Tenure: Start Date: End Date: Lease Term: Term Remaining: Leasehold 14/05/2007 01/01/3004 999 years from 1 January 2005 979 years

#### Local Area

Local Authority:	Manchester	
<b>Conservation Area:</b>	No	
Flood Risk:		
• Rivers & Seas	No Risk	
<ul> <li>Surface Water</li> </ul>	Very Low	

(Standard - Superfast - Ultrafast)

mb/s



**Estimated Broadband Speeds** 



### Mobile Coverage:

(based on calls indoors)



Satellite/Fibre TV Availability:





### Area **Schools**



Charlestown O Charlestown Road Horston	Brak Broadway, Interchange	Stories Road
Boggart Hole Clough	Moston Moston 1 New Moston	
B6393 Auston Lane	Nuthurst Road	Primary Secondary College Private

	Nursery	Primary	Secondary	College	Private
St Matthew's RC High School Ofsted Rating: Special Measures   Pupils: 1289   Distance:0.22					
St Margaret Mary's RC Primary School Manchester Ofsted Rating: Good   Pupils: 341   Distance:0.31					
St Mary's CofE Primary School Moston Ofsted Rating: Good   Pupils: 230   Distance:0.34					
New Moston Primary School Ofsted Rating: Good   Pupils: 544   Distance:0.37					
Whitegate End Primary and Nursery School Ofsted Rating: Good   Pupils: 212   Distance:0.58					
Charlestown Community Primary School Ofsted Rating: Good   Pupils: 462   Distance:0.68					
Camberwell Park Specialist Support School Ofsted Rating: Special Measures   Pupils: 188   Distance:0.68					
Moston Fields Primary School Ofsted Rating: Good   Pupils: 426   Distance:0.68					
	Ofsted Rating: Special Measures   Pupils: 1289   Distance:0.22         St Margaret Mary's RC Primary School Manchester         Ofsted Rating: Good   Pupils: 341   Distance:0.31         St Mary's CofE Primary School Moston         Ofsted Rating: Good   Pupils: 230   Distance:0.34         New Moston Primary School         Ofsted Rating: Good   Pupils: 544   Distance:0.37         Whitegate End Primary and Nursery School         Ofsted Rating: Good   Pupils: 212   Distance:0.58         Charlestown Community Primary School         Ofsted Rating: Good   Pupils: 462   Distance:0.68         Camberwell Park Specialist Support School         Ofsted Rating: Special Measures   Pupils: 188   Distance:0.68         Moston Fields Primary School	Ofsted Rating: Special Measures   Pupils: 1289   Distance:0.22         St Margaret Mary's RC Primary School Manchester         Ofsted Rating: Good   Pupils: 341   Distance:0.31         St Mary's CofE Primary School Moston         Ofsted Rating: Good   Pupils: 230   Distance:0.34         New Moston Primary School         Ofsted Rating: Good   Pupils: 230   Distance:0.34         New Moston Primary School         Ofsted Rating: Good   Pupils: 544   Distance:0.37         Whitegate End Primary and Nursery School         Ofsted Rating: Good   Pupils: 212   Distance:0.58         Charlestown Community Primary School         Ofsted Rating: Good   Pupils: 462   Distance:0.68         Camberwell Park Specialist Support School         Ofsted Rating: Special Measures   Pupils: 188   Distance:0.68         Moston Fields Primary School	Ofsted Rating: Special Measures   Pupils: 1289   Distance:0.22         St Margaret Mary's RC Primary School Manchester         Ofsted Rating: Good   Pupils: 341   Distance:0.31         St Mary's CofE Primary School Moston         Ofsted Rating: Good   Pupils: 230   Distance:0.34         New Moston Primary School         Ofsted Rating: Good   Pupils: 544   Distance:0.37         Whitegate End Primary and Nursery School         Ofsted Rating: Good   Pupils: 212   Distance:0.58         Charlestown Community Primary School         Ofsted Rating: Good   Pupils: 462   Distance:0.68         Charlestown Community Primary School         Ofsted Rating: Good   Pupils: 462   Distance:0.68         Moston Fields Primary School	Ofsted Rating: Special Measures   Pupils: 1289   Distance:0.22         St Margaret Mary's RC Primary School Manchester         Ofsted Rating: Good   Pupils: 341   Distance:0.31         St Mary's CofE Primary School Moston         Ofsted Rating: Good   Pupils: 230   Distance:0.34         New Moston Primary School         Ofsted Rating: Good   Pupils: 544   Distance:0.37         Whitegate End Primary and Nursery School         Ofsted Rating: Good   Pupils: 212   Distance:0.58         Charlestown Community Primary School         Ofsted Rating: Good   Pupils: 462   Distance:0.68         Charlestown Community Primary School         Ofsted Rating: Good   Pupils: 462   Distance:0.68         Charlestown Community Primary School         Ofsted Rating: Special Measures   Pupils: 188   Distance:0.68         Moston Fields Primary School         Ofsted Rating: Special Measures   Pupils: 188   Distance:0.68	Ofsted Rating: Special Measures   Pupils: 1289   Distance:0.22         St Margaret Mary's RC Primary School Manchester         Ofsted Rating: Good   Pupils: 341   Distance:0.31         St Mary's CofE Primary School Moston         Ofsted Rating: Good   Pupils: 230   Distance:0.34         New Moston Primary School         Ofsted Rating: Good   Pupils: 230   Distance:0.34         New Moston Primary School         Ofsted Rating: Good   Pupils: 544   Distance:0.37         Whitegate End Primary and Nursery School         Ofsted Rating: Good   Pupils: 212   Distance:0.58         Charlestown Community Primary School         Ofsted Rating: Good   Pupils: 462   Distance:0.68         Charlestown Community Primary School         Ofsted Rating: Good   Pupils: 462   Distance:0.68         Ofsted Rating: Special Measures   Pupils: 188   Distance:0.68         Moston Fields Primary School



### Area **Schools**



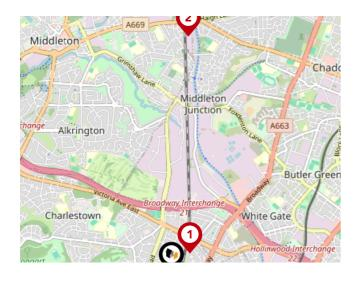
Higher Blackley	toria Avenue	Vicionia	1	Butler Green	Coppice T	
Blackley	Chats	WO Broadwar	HI ( )	e Gate	Copster Hill Hollins	
Crùmpsall	Boggart Hole Clough		lew Moston	Hollinwood	Limeside	Automatica
A665 Cheetham	Harpurhey	Hessa Muston 13	tilsworth		M60	Eardsley

		Nursery	Primary	Secondary	College	Private
9	Co-op Academy North Manchester Ofsted Rating: Good   Pupils: 1259   Distance:0.69					
10	Mather Street Primary School Ofsted Rating: Good   Pupils: 210   Distance:0.82		<ul> <li>Image: A start of the start of</li></ul>			
	Spring Brook Academy Ofsted Rating: Good   Pupils: 111   Distance:0.89			$\checkmark$		
12	Harpurhey Alternative Provision School Ofsted Rating: Inadequate   Pupils: 24   Distance:0.93			$\checkmark$		
13	Co-op Academy Broadhurst Ofsted Rating: Good   Pupils: 231   Distance:0.93					
•	Halcyon Way School Ofsted Rating: Not Rated   Pupils: 108   Distance:0.93					
15	St John Bosco RC Primary School Ofsted Rating: Requires improvement   Pupils: 223   Distance:0.96					
16	SMS Changing Lives School Ofsted Rating: Good   Pupils: 40   Distance:1.05					



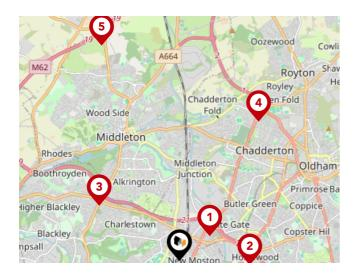
### Area Transport (National)





#### National Rail Stations

Pin	Name	Distance
1	Moston Rail Station	0.24 miles
2	Mills Hill (Manchester) Rail Station	2.1 miles
3	Ashburys Rail Station	3.52 miles



### Ancaster Forest of Bowland National Landscape OPreston Vest-vorkshire-Wakefield Manchu-ter Liverpool Saph

### Trunk Roads/Motorways

Pin	Name	Distance
1	M60 J21	0.69 miles
2	M60 J22	1.24 miles
3	M60 J20	1.71 miles
4	A627(M) J1	2.83 miles
5	M62 J19	4.03 miles

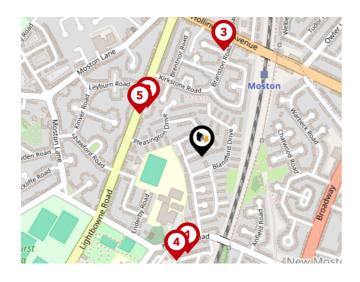
#### Airports/Helipads

Pin	Name	Distance
	Manchester Airport	11.7 miles
2	Leeds Bradford Airport	31.97 miles
3	Speke	30.79 miles
4	Highfield	39.75 miles



### Area Transport (Local)





### **Bus Stops/Stations**

Pin	Name	Distance
1	St Matthew's High School	0.22 miles
2	Leyburn Road	0.16 miles
3	Branston Road	0.24 miles
4	St Mary's Road	0.24 miles
5	Leyburn Road	0.17 miles



### Local Connections

Pin	Name	Distance
	Failsworth (Manchester Metrolink)	0.88 miles
2	Newton Heath & Moston (Manchester Metrolink)	1.25 miles
3	Hollinwood (Manchester Metrolink)	1.13 miles





# 

### Martin & Co

Martin & Co Rochdale have specialised in Sale, Rental and Block Management of properties from our offices at 15b Cheetham Street since February 2007. We offer a wide selection of properties 'For Sale' and 'To Rent' in and around the Rochdale and Bury areas. In addition, we manage Blocks for leaseholders across a wider area of the North West.

Our team has a wealth of experience within all aspects of the property industry and has built strong and loyal relationships with sellers, landlords, leaseholders, investors, tenants and contractors.

Martin & Co can also help secure your new mortgage, with the assistance of our Mortgage advisors, who have access to a panel of 80 lenders.

We offer a unique combination of expertise and outstanding company values, bringing you the very best service at all times, alongside innovative marketing. At Martin & Co Rochdale we enjoy the constant reward of striving for excellence. Please do contact a member of our dedicated team and we will do our best to help you!

### Martin & Co **Testimonials**

#### **Testimonial 1**

Cannot recommend Martin and Co more highly for a house sale.

#### **Testimonial 2**

After an abysmal time with a previous estate agents where our house sold and fell through three times due to the buyers not being tied in when they had theirs offers accepted - to come to Martin and Co who had a none refundable deposit when you make an offer was absolutely brilliant.

#### **Testimonial 3**

From our first phone call with Abby, first meeting on appraisal (where they actually helped us move things out of each room for the photos) to then dealing with Cerys too it's just been a pleasure.

#### **Testimonial 4**

Our sale did not go smoothly but to have Cerys and Abby behind us fighting our corner was brilliant!



/martincouk

/martinco\_uk

/MartinCoUK /martin-&-co-

MIR - Material Info





\*\*\*\*

\*\*\*\*







### Martin & Co Data Quality

We are committed to comprehensive property data being made available upfront to make the home buying and selling process quicker, easier and cheaper. This is why we have partnered with Sprift, the UK's leading supplier of propertyspecific data.



## Contains public sector information licensed under the Open Government License v3.0

The information contained within this report is for general information purposes only and to act as a guide to the best way to market your property for the asking price.

Sprift Technologies Ltd aggregate this data from a wide variety of sources and while we endeavour to keep the information up to date and correct, we make no representations or warranties of any kind, express or implied, about the completeness, accuracy, reliability, of the information or related graphics contained within this report for any purpose.

Any reliance you place on such information is therefore strictly at your own risk. In no event will we be liable for any loss or damage including without limitation, indirect or consequential loss or damage, or any loss or damage whatsoever arising from loss of data or profits arising out of, or in connection with, the use of this report.



#### Martin & Co

15B Cheetham St Rochdale OL16 1DG 01706 648277 rochdale@martinco.com rochdale.martinco.com



Land Registry







Historic England







Valuation Office Agency

